Census Bureau: Business, Industry, and Economic Resiliency

Adapting to Hurricane Recovery Responses during a Pandemic

2022 National Hurricane Conference

Presented by:

Earlene K.P. Dowell Ryan Ricciardi U.S. Census Bureau



Emergency Management Resources on Census.gov

• For Ongoing Events

- Emergency Management site on Census.gov
- OnTheMap for Emergency Management
- COVID-19 Data Hub
- My Community Explorer
- For "What If" Planning
 - Census Business Builder: Regional Analyst Edition (CBB:RAE)
 - American Community Survey
 - Community Resilience
 - Data.Census.Gov



Emergency Management site on census.gov



Recent Events



2021 South and Midwest Tornadoes

VIEW MORE

Search and rescue efforts are ongoing after storms and tomedoes left a catastrophic path of destruction Fridey night.

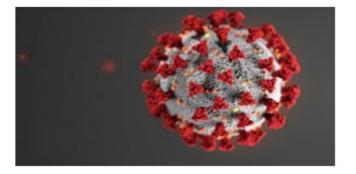
3

VIEW ALL EVENTS





Emergency Management site on census.gov



Coronavirus (COVID-19) Pandemic

The 2019–21 coronavirus pandemic is an ongoing viral pandemic of coronavirus disease 2019.

NOAA 2021 Atlantic Hurricane Season Outlook

NUMBER OF STREET HER PERSONNEL NUMBER OF STREET, STREE

The 2021 Atlantic hurricane season outlook is an official product of the National Oceanic and Atmospheric Administration (NOAA) Climate Prediction Center (CPC).



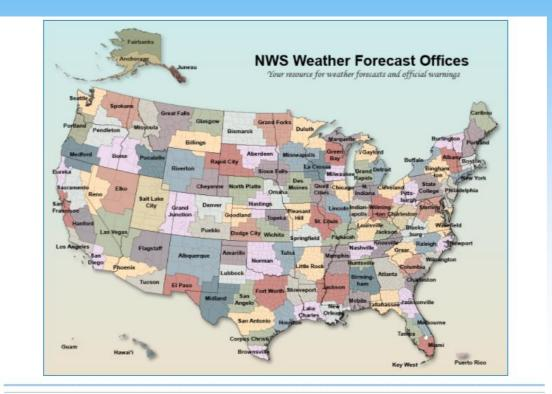
NOAA's National Weather Service (NWS) Weather Forecast Offices (WFOs)

The Census Bureau provides key demographic and business data that weather forecasters and broadcasters can use their work.



OD

NWS Weather Forecast Offices





US Dept of Commerce National Oceanic and Atmospheric Administration National Weather Service Southern Region Headquarters 819 Taylor Street, Room 10A06 Fort Work, TX 78102

Disclaimer Privacy Pol Information Quality Freedom o Help (FOIA) Glossary About Us Career Opp

Privacy Policy Freedom of Information Act (FOIA) About Us Career Opportunities



Comments? Questions? Please Contact Us.

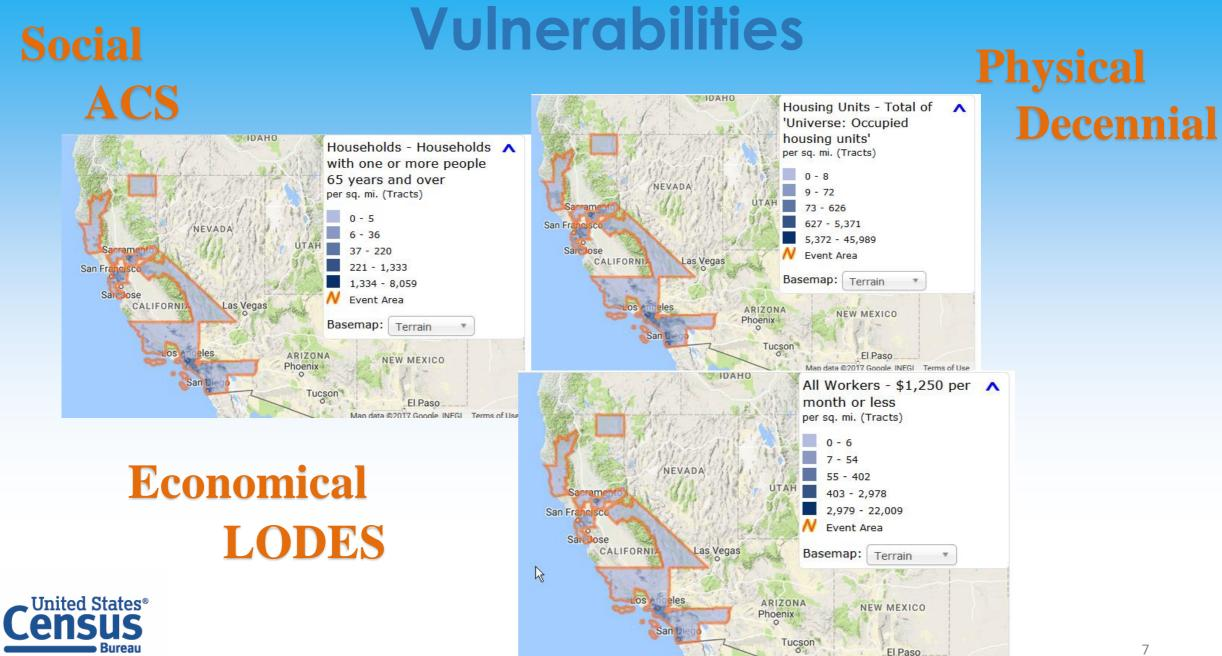
OnTheMap.CES.Census.Gov/em





· Flexible Analyses & Visualizations





p data @2017 Google_INEGL_Terms of Use

50 States Named Disaster Declarations

Search:			Filter 🔹 U.S. C	ensus Bureau data for disast	ers, natural hazards, ar	d weather events. Click for more information
Pacific Storms.						
Events as of 06/04/2020 🖀	<	H	ha diata	1. 1. 1. 1. 1. 1. 1. 1. 1. 1. 1. 1. 1. 1	ONTARIO	Legend & Map Controls
lurricanes Tropical Storm Cristobal Arkansas, Louisiana, Mississippi and 4 other States	^	-			2.1	Event Types
Affected Population: 14,341,560			i i i i i i i i i i i i i i i i i i i			Current Wind Radii
Vildfires Sawtooth Fire Zip 85118				- 6 ³⁵ 20		Forecast Area (Cone of Uncertainty)
Affected Population: 477				<u> </u>		Perimeter
Ocotillo Fire Zip 85331			PE A A A	United State		⊡ Floods
Affected Population: 221			San San	A DECRADO	物語てした。	Likely
Pony Express Fire Zip 89403			a contra Alto		00 00 00 V	Occurring or Imminent ☑ Winter Weather
Affected Population: 21			20			Forecasted Snowfall
Narrow Ditch Fire Zip 33196			San Die yc		0	Forecasted Freezing Rain
Affected Population: 14			1	· 编》		Consider Declaration Areas Consider Declaration
East Desert Fire Zip 85331			1			Basemap: Terrain
Affected Population: 3				Mexico	Mexico	Zoom To: AK HI US
Decourcy Mountain Fire No data		-		INICALCO A		Cuba
Affected Population: 0		Google		Mexico City	A	Map data @2020 Google, INEGI Terms of Use

Privacy Policy | 2010 Census | Data Tools | Information Quality | Product Catalog | Contact Us | Home Source: U.S.Census Bureau, Center for Economic Studies, LEHD | e-mail: CES.OnTheMap.Feedback@census.gov



OnTheMap for Emergency Management

OnTheMap for Emergency Management Census Search: Filter * Update (September 15, 2021): Click here to read about application changes related to the COVID-19 Pandemic Legend & Map Controls Events as of 04/07/2022 Canada . Wildfires Event Types Kidd Fire Tropical Storms Carbon town, TX, Gorman city, TX Current Wind Radii Affected Population: 747 Wind History (Cumulative Swath) Ncar Fire Forecast Area (Cone of Uncertainty) Zip 80025, 80305 Wildfires Affected Population: 245 📕 🍌 Perimeter Wheat Field Fire Floods Eastland County, TX, Callahan County, TX Likely Affected Population: 95 Cccurring or Imminent Veterans Lake Fire Fire Winter Weather Zip 73086 Affected Population: 87 Forecasted Snowfall Canadian River Bottom Fire Forecasted Freezing Rain Hemphill County, TX, Roberts County, TX Puerto Rico Disaster Declaration Areas Affected Population: 78 Emergency or Disaster Declaration Guatemala Washita River Fire Fire Nicaragua COVID-19 Pandemic Oklahoma, Texas Venezuela Emergency or Disaster Declaration Affected Population: 61 Guyana Surin Colombia Bia L Fire Google Basemap: Terrain Hood County, TX, Erath County, TX Affected Dopulation: 47



Λ

3 Major Hurricanes that Made Landfall in the U.S. in 2020

- Hurricane Laura
- Hurricane Delta
- Hurricane Zeta



3 Major Hurricanes that Made Landfall in the U.S. in 2020

What We Learned From the OnTheMap for. **Emergency Management Data Tool**

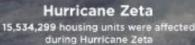
Hurricane Laura

4,148,004 housing units were affected during Hurricane Laura

2 5.11	Housin	aing units	
	Characteristic	Entimate	
	Total	4,148,004	
	Bidt 2014 or later	11,768	
	Bulk 2010 to 2018		
	mail: 2000/00 2000	681.714	
No.	ULUE 1000 to 1000	642,076	
Mar H	Bull: 1360 to 1369	648540	

Hurricane Delta 2,417,611 housing units were affected during Hurricane Delta

Housing units				
Characteristic	Estimate	Margi		
Total	2,417,611	2,6		
Bull 2014 or taken	10,791	1.7		
Bull 2010 to 2013	212.461			
Bull 2000 to 2009	41231	-		
Bull 1996 to 1998	342,814	100		
Built 1980 to 1989	3775,148	- 49		



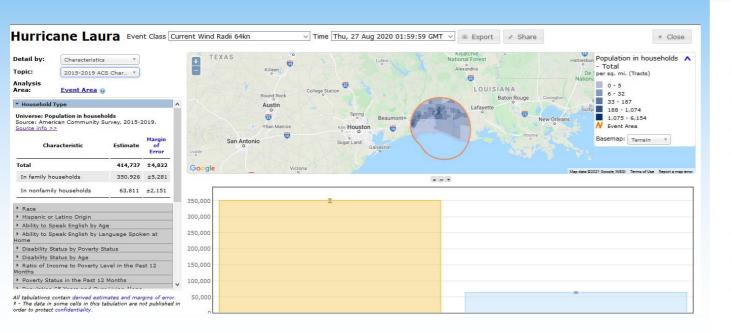
	meane zeta
,299 ho	ousing units were affected
durir	ng Hurricane Zeta

inclusion and	Housing units			
20	Characteristic	Estimate	Hargin of error	
	Tatal	15,554,259	4,647	
	Built 2014 or later	201,947	3,061	
	Bull 2010 to 2013	493,205	4:325	100
-	Bull 2000 to 2009	2,971 A21	10,944	
- 21	Buil 1990 to 1998	2,723,870	11,493	P
TATE	BILL PRED TO THE	2.427(754	10,845	а.
-		-	1	

artment of Comment

Source: On The Map for Emergency Managene https://onthemas.ces.census.gov/em

Hurricane Laura



Funding Obligations

Individual Assistance	Amount
Total Housing Assistance (HA) - Dollars Approved	\$166,239,649.77
Total Other Needs Assistance (ONA) - Dollars Approved	\$67,678,365.76
Total Individual & Households Program Dollars Approved	\$233,918,015.53
Individual Assistance Applications Approved	75967

Public Assistance	Amount
Emergency Work (Categories A-B) - Dollars Obligated	\$385,527,590.65
Permanent Work (Categories C-G) - Dollars Obligated	\$6,643,322.14
Total Public Assistance Grants Dollars Obligated	\$398,378,520.55

Hazard Mitigation Assistance	Amount
Hazard Mitigation Grant Program (HMGP) - Dollars Obligated	\$0.00



2 Hurricanes, a Flood, a Winter Storm, and a Tornado Hit Lake Charles

After 2 Hurricanes, Lake Charles Fears Its Cries for Help Have Gone Unheard

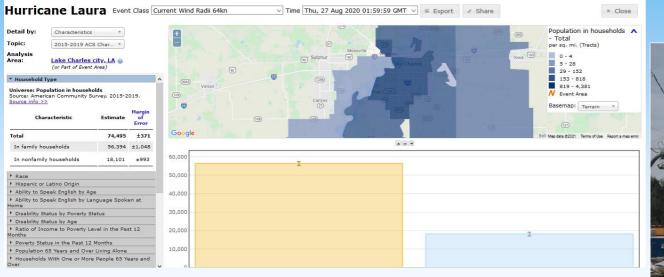
The city was shredded by Hurricanes Laura and Delta. But the needs of Lake Charles have been overlooked in a year of disaster and unrest.







Lake Charles Vulnerabilities

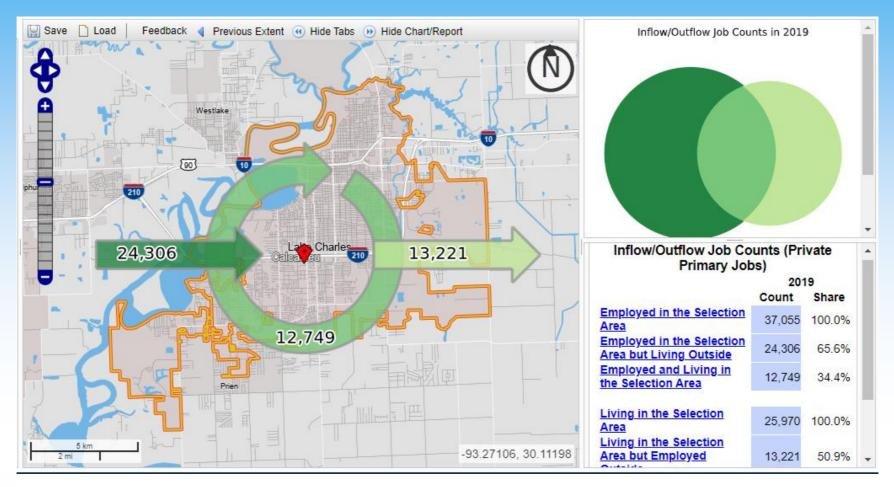




Downed power lines and debris litter a street in Lake Charles on Thursday morning after Hurricane Laura tore through the area.



OnTheMap Inflow/Outflow





The COVID-19 Data Hub

The Hub Includes:

- Impact Planning Report
- Tiles for Census
 COVID Programs
- Policy Maps
- Downloadable Resources
- Links to Other Federal and Private Datasets
- New Data Equiity Tools Section

Census US Census Bureau COVID-19 Site

Census Programs What's New FAQs

COVID-19 Demographic and Economic Resources

United States Census Bureau

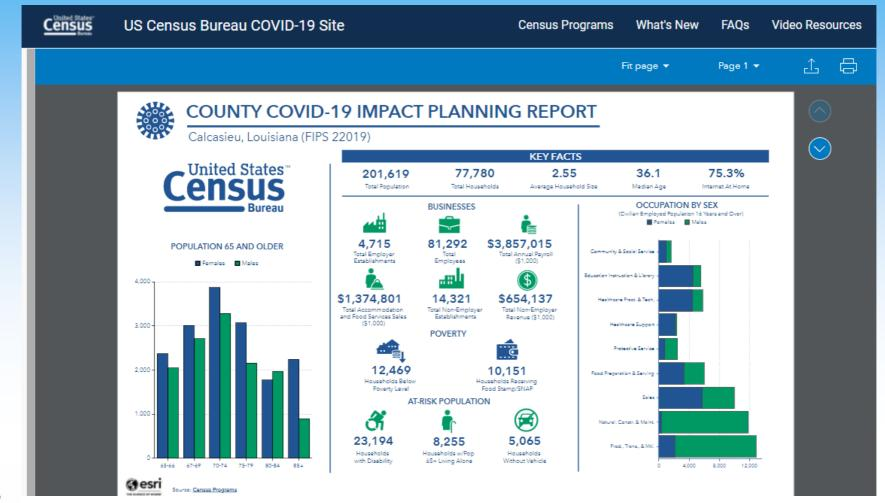
Share via: 🖂 🍠 😝



Sign up here to stay connected. Your Feedback would be greatly appreciated.



The COVID-19 Data Hub





My Community Explorer

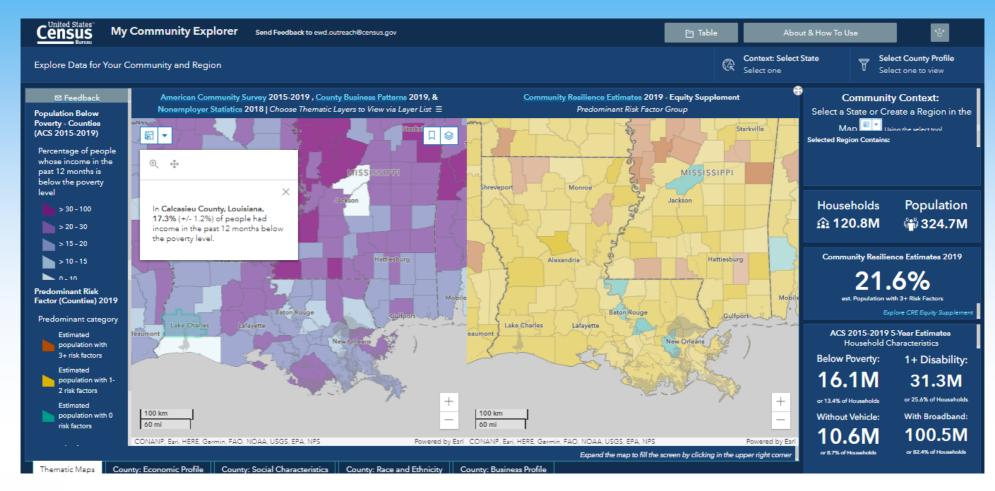
My Community Explorer Includes:

- Community Resilience Estimates (CRE)
- American Community Survey (ACS)
- County Business Patterns (CBP)
- Nonemployer Statistics (NES)





My Community Explorer

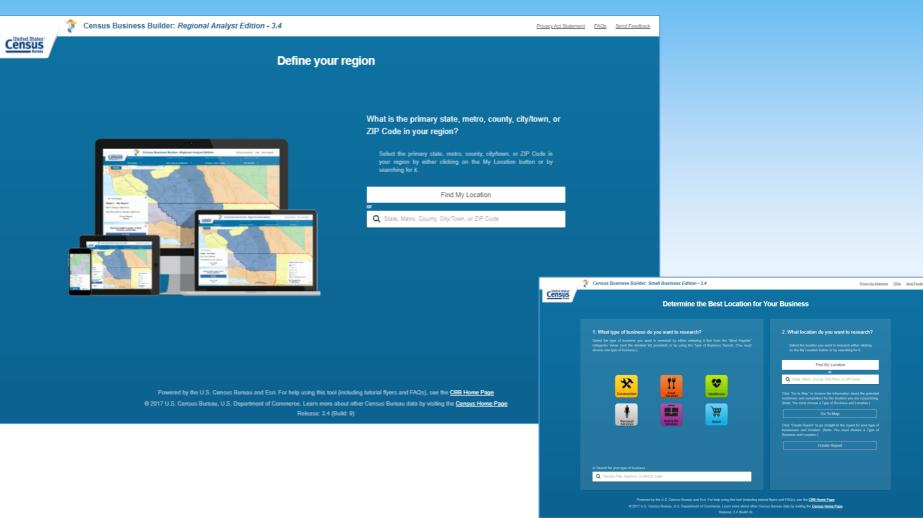




Census Business Builder

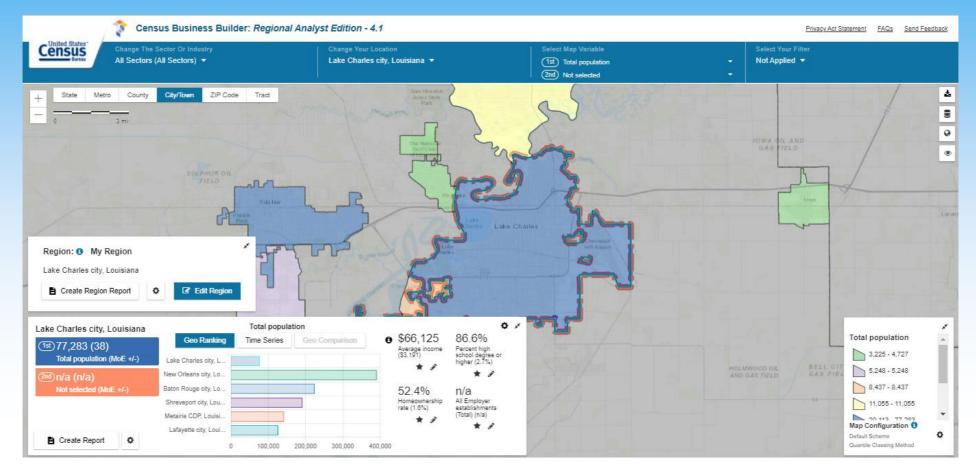
CBB Includes:

- Access to data from Census, USDA, BLS, and Esri
- Data presented in interactive maps and reports
- Metros and
 Industry Clusters
- CBB:RAE includes Region Tool and Minority/Women/ Veteran-owned business data





Census Business Builder





Resources

- Help and Documentation for:
 OnTheMap for Emergency Management <u>Tutorials</u>
- OnTheMap <u>Analysis Guides</u>
- Covid-19 Data Hub <u>Overview</u>
- My Community Explorer <u>How to Use</u>
- Census Business Builder <u>How to Use</u>



Q & A and Thank You!

Contact us at: Earlene.KP.Dowell@census.gov



